Addressit.egal Jurisdictional Planning and Zoning Planning and Zoning	4007 0 OAVLEY AVE	- F. TAALIBA
Incident None Catagory Ca	1097 S GAYLEY AVE	▼ Font: A A A +/-
Incident None Catagory Ca	Address/Legal	****
Incident None Catagory Ca	Jurisdictional	
Incident None Catagory Ca		
influids Area (Zoring Code) No leases the Millade Codinance No	Planning and Zoning	
influids Area (Zoring Code) No leases the Millade Codinance No	Special Notes	
influids Area (Zoring Code) No leases the Millade Codinance No	Zoning	LOCAL CONTRACTOR CONTR
influids Area (Zoring Code) No leases the Millade Codinance No		
influids Area (Zoring Code) No leases the Millade Codinance No		
West Los Angeles Jeseine Marianication Mo Vest Los Angeles Transportation Improvement and Mitigation Pedicin Plan Area West Los Angeles Transportation Improvement and Mitigation Pedicin Plan Area West Los Angeles Jesein Plan Area Jesein Plan Ar		Total Control
West Los Angeles Jeseine Marianication Mo Vest Los Angeles Transportation Improvement and Mitigation Pedicin Plan Area West Los Angeles Transportation Improvement and Mitigation Pedicin Plan Area West Los Angeles Jesein Plan Area Jesein Plan Ar		
Description Area West Los Angeles Transportation Improvement and Mitigation Peoritic Plan Area Westwood Community Design Review Board Review Review Roord Review Review Roord Roore Review Board Review Roord Roore Review Roord Roore Review Roord Roore Review Roord Roore Ro		
West Los Anseles Transportation Improvement Annual Provision Transportation Improvement Annual Provision Transportation Improvement Annual Provision Transportation Transportat		No
Transportation Improvement and Milisation Application Plan Area Westwood Community Design Review No POD - Pedestrian Oriented None Statication Overlay Westwood Village Illisoric Preservation Review No POD - Community Design None Vestray None Vestray None Vestray No None OF I Pant Zone No None OF I Pant Zone No None OF I Pant Zone No None OF I Pant Zone No None OF I Pant Zone No None OF I Pant Zone No None OF I Pant Zone No None OF I Pant Zone No None OF I Pant Zone No None OF I Pant Zone No None OF I Pant Zone No No Public Safety Public Safety	Ordinance	41
Podestrian Oriented None listricts One Community Design None Overlay N	Specific Plan Area	Transportation Improvement
Podestrian Oriented None listricts One Community Design None Overlay N	Specific Plan Area	Westwood Community Design
Podestrian Oriented None listricts One Community Design None Overlay N	Specific Plan Area	
Popularity Registration Oriented None instruction of the Community Design None versity None vers		
ISO - Neighborhood No Istabilization Overlay Streetscape No Istabilization Overlay Streetscape No Istabilization Overlay Streetscape No Istabilization Overlay None Wedevelopment Agency No Istabilization Overlay None Istabilization No Istabilizati	POD - Pedestrian Oriented	1007
ISO - Neighborhood No Istabilization Overlay Streetscape No Istabilization Overlay Streetscape No Istabilization Overlay Streetscape No Istabilization Overlay None Wedevelopment Agency No Istabilization Overlay None Istabilization No Istabilizati	Districts	S 26 20 7.
ISO - Neighborhood No Istabilization Overlay Streetscape No Istabilization Overlay Streetscape No Istabilization Overlay Streetscape No Istabilization Overlay None Wedevelopment Agency No Istabilization Overlay None Istabilization No Istabilizati	***	None
Iso-Neighborhood No Itabilization Overlay Itreetscape No Itign District No Idaptive Reuse Incentive None Idaptive Reuse Incentive		A STATE OF THE STA
dignt District No digntive Reuse Incentive None was RRA - Community None dedevelopment Agency Pentral City Parking No Downtown	NSO - Neighborhood Stabilization Overlay	No
Adaptive Reuse Incentive None wea Wea RRA - Community None Redevelopment Agency Rentral City Parking No Building Line None Building Line None Building Line None Building Line No Building Line No Case Numbers Case Numbers Citywide/Code Amendment Cases Additional Selsmic Hazards Economic Development Areas Public Safety	Streetscape	No
MERA - Community None Redevelopment Agency Rentral City Parking No Rentral	Sign District	No
RA - Community None ledevelopment Agency ledevelopm	Adaptive Reuse Incentive	None
Redevelopment Agency Fentral City Parking No Downtown Parking No D	Area	101
Downtown Parking No Building Line None Building Line None Building Line No Building Line None Building	CRA - Community Redevelopment Agency	256590
Downtown Parking No Building Line None Building Line None Building Line No Building Line None Building	Central City Parking	1,722,74.00
DOOF PER Park Zone No Assessor Case Numbers Citywide/Code Amendment Cases Additional Seismic Hazards Economic Development Areas Public Safety	Downtown Parking	The state of the s
DOOF PER Park Zone No Assessor Case Numbers Citywide/Code Amendment Cases Additional Seismic Hazards Economic Development Areas Public Safety	Building Line	
 ▶ Assessor ▶ Case Numbers ▶ Citywide/Code Amendment Cases ▶ Additional ▶ Seismic Hazards ▶ Economic Development Areas ▶ Public Safety 	500 Ft School Zone	14.44
Case Numbers Citywide/Code Amendment Cases Additional Seismic Hazards Economic Development Areas Public Safety	500 Ft Park Zone	No
 ▶ Citywide/Code Amendment Cases ▶ Additional ▶ Seismic Hazards ▶ Economic Development Areas ▶ Public Safety 	Assessor	
► Seismic Hazards		
► Seismic Hazards		dment Cases
The state of the s	Total or all market or a second or a secon	
The state of the s	A POLICE CHEMICAL AND REPORT AND A POLICE CHEMICAL PROPERTY OF THE CHEM	
The state of the s	Economic Developm	ent Areas
Streets Copyright (c) Thomas Brothers Maps, Inc. Generalized Zoning	▶ Public Safety	
1000 - 10		

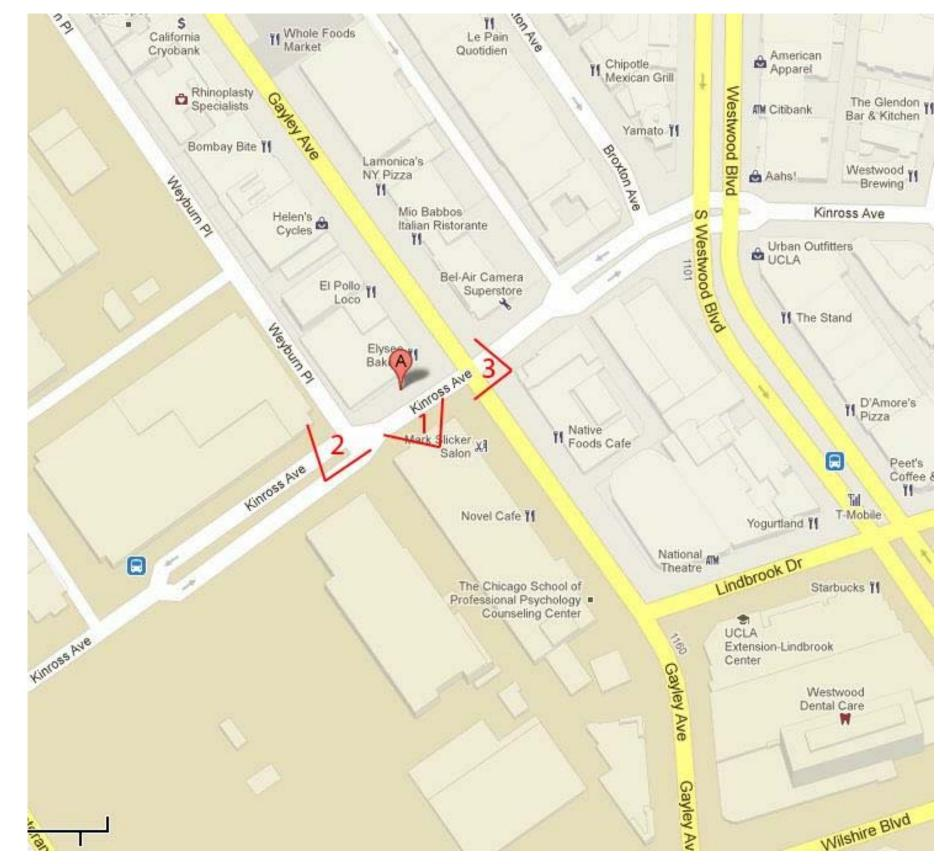


IMAGE MAP





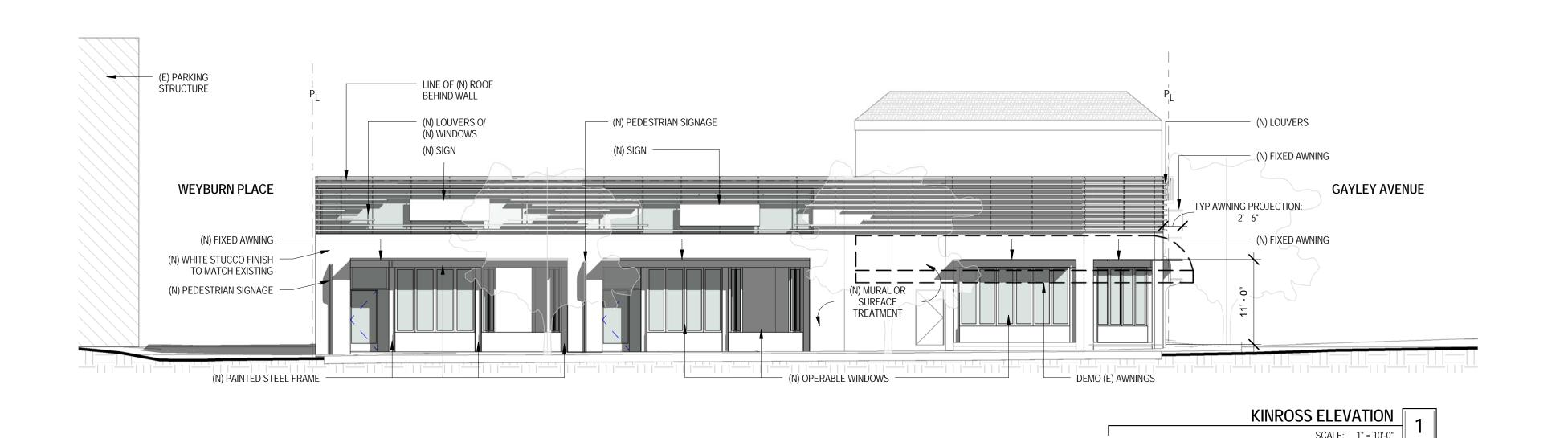


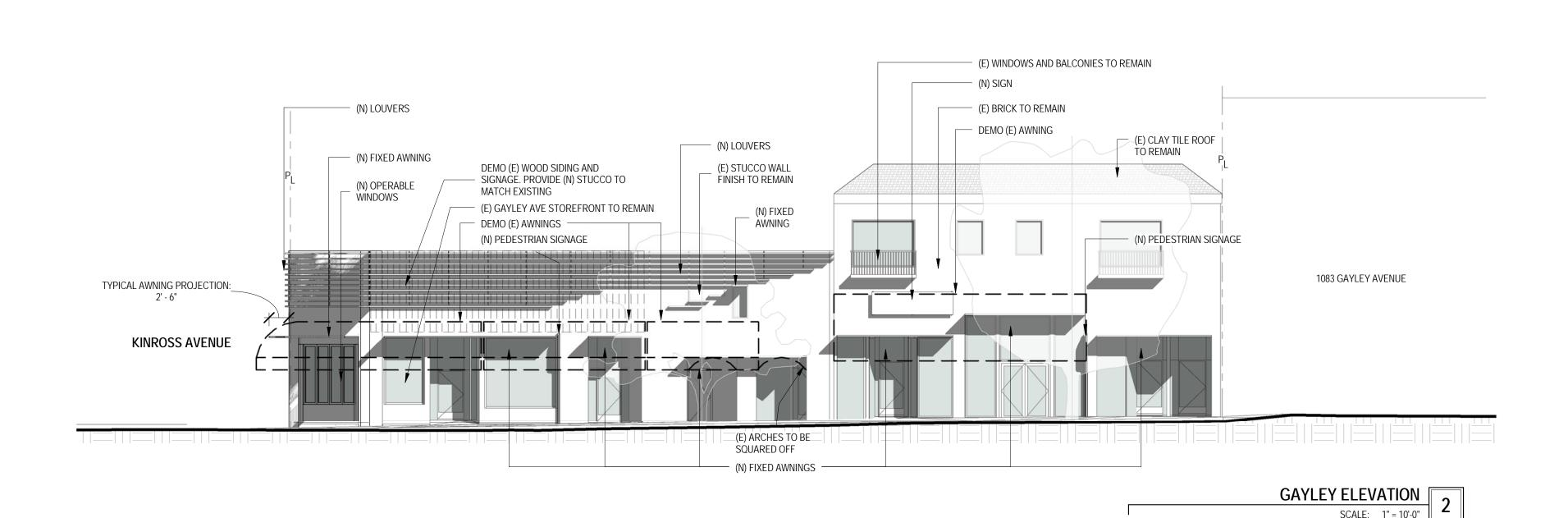


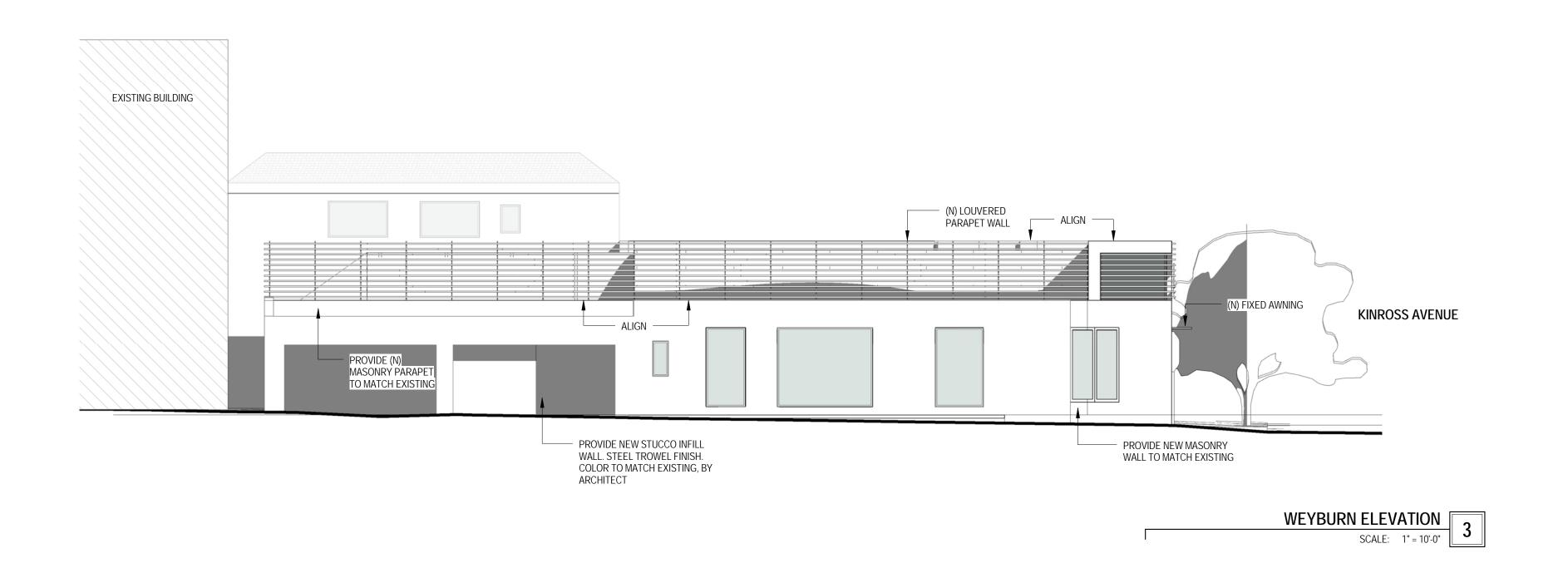
1085-1099 GAYLEY AVE. & 10951-10959 KINROSS AVE.











STUCCO BENJAMIN MOORE CLASSIC COLORS 858 - ATHENA WOOD LOUVERS
BENJAMIN MOORE CLASSIC COLORS
1547 - DRAGON'S BREATH

STEEL & WINDOW FRAME KAWNEER PERMAFLUOR - CHARCOAL





KINROSS ELEVATION VIEW



WEYBURN & KINROSS CORNER VIEW



GAYLEY & KINROSS CORNER VIEW



GAYLEY & KINROSS CORNER VIEW - NIGHT





VEHICULAR SIGN

PEDESTRIAN SIGN



